What Makes a Great Lakes Coastal Community "Resilient"? and How to Plan for One?



Coastal Navigator Training

St. Joseph, MI October 25, 2017

Richard K. Norton

Urban and Regional Planning Program
University of Michigan



Sustainable Development:

"...development that meets the needs of the present without compromising the the ability of future generations to meet their own needs." World Commission on Economic Development, 1987



Sustainable Development:

"...development that meets the needs of the present without compromising the the ability of future generations to meet their own needs." World Commission on Economic Development, 1987

- Sustainable yield of renewable resources
- Measured depletion of non-renewable resources
- Intergenerational equity
- More theoretical



Sustainable Development:

"...development that meets the needs of the present without compromising the the ability of future generations to meet their own needs." World Commission on Economic Development, 1987

- Sustainable yield of renewable resources
- Measured depletion of non-renewable resources
- Intergenerational equity
- More theoretical

Smart Growth:

"... an approach to development that encourages a mix of building types and uses, diverse housing and transportation options, development within existing neighborhoods, and community engagement."

Smart Growth America



Sustainable Development:

"...development that meets the needs of the present without compromising the the ability of future generations to meet their own needs." World Commission on Economic Development, 1987

- Sustainable yield of renewable resources
- Measured depletion of non-renewable resources
- Intergenerational equity
- More theoretical

Smart Growth:

"... an approach to development that encourages a mix of building types and uses, diverse housing and transportation options, development within existing neighborhoods, and community engagement."

Smart Growth America

- Focused especially on land form, fiscal impacts
- A response to sprawl
- More concrete / applied



Sustainable Development:

"...development that meets the needs of the present without compromising the the ability of future generations to meet their own needs." World Commission on Economic Development, 1987

- Sustainable yield of renewable resources
- Measured depletion of non-renewable resources
- Intergenerational equity
- More theoretical

Smart Growth:

"... an approach to development that encourages a mix of building types and uses, diverse housing and transportation options, development within existing neighborhoods, and community engagement."

Smart Growth America

- Focused especially on land form, fiscal impacts
- A response to sprawl
- More concrete / applied

Resiliency:

"... a measure of the sustained ability of a community to utilize available resources to respond to, withstand, and recover from adverse situations."

Planning for Community Resilience in Michigan Handbook, 2017



Sustainable Development:

"...development that meets the needs of the present without compromising the the ability of future generations to meet their own needs." World Commission on Economic Development, 1987

- Sustainable yield of renewable resources
- Measured depletion of non-renewable resources
- Intergenerational equity
- More theoretical

Smart Growth:

"... an approach to development that encourages a mix of building types and uses, diverse housing and transportation options, development within existing neighborhoods, and community engagement."

Smart Growth America

- Focused especially on land form, fiscal impacts
- A response to sprawl
- More concrete / applied

Resiliency:

"... a measure of the sustained ability of a community to utilize available resources to respond to, withstand, and recover from adverse situations."

Planning for Community Resilience in Michigan Handbook, 2017

- Incorporates principles / ideals of sustainable development and smart growth
- Adds responsiveness and adaptability to system shocks (natural and/or economic)
- Goal: return to "normal" or, preferably, something better



Sustainable / Smart / Resilient Communities *Principles*

Sustainable Development:

- Live in harmony with nature
- Livable built environments
- Place-based economy
- Equitable access
- Polluters pay
- Responsible regionalism

Plus public participation

(Berke and Conroy, 2000)

Sustainable / Smart / Resilient Communities *Principles*

Sustainable Development:

- Live in harmony with nature
- Livable built environments
- Place-based economy
- Equitable access
- Polluters pay
- Responsible regionalism
 Plus public participation
 (Berke and Conroy, 2000)

Smart Growth:

- Mixed land use
- Compact building design
- Mixed housing opportunities/choice
- Walkable neighborhoods
- Distinctive, attractive communities
- Preserved open space, farmland, natural beauty
- Reinvestment in existing communities
- Multi-modal transportation
- Predictable, fair, cost-effective development decisions
- Citizen / stakeholder participation

(US EPA)

Sustainable / Smart / Resilient Communities *Principles*

Sustainable Development:

- Live in harmony with nature
- Livable built environments
- Place-based economy
- Equitable access
- Polluters pay
- Responsible regionalism *Plus* public participation (Berke and Conroy, 2000)

Smart Growth:


- Mixed land use
- Compact building design
- Mixed housing opportunities/choice
- Walkable neighborhoods
- Distinctive, attractive communities
- Preserved open space, farmland, natural beauty
- Reinvestment in existing communities
- Multi-modal transportation
- Predictable, fair, cost-effective development decision
- Citizen / stakeholder participation (US EPA)

Resiliency:

= **sustainability** plus **smart growth** <u>plus</u>:

- Tailor to threats unique to setting, paying attention especially to hazards and vulnerability
- Use the best data / scientific knowledge available, but don't wait for perfect knowledge
- Employ decision-making tools that account for uncertainty
- Leverage natural systems (green infrastructure) as much as possible
- Adopt "no-regrets" policies





What Makes a Community "Coastal"?



Coastal Areas Defined

By their very nature, coastal zones are mercurial places, formed and reformed constantly by the irresistible forces of the sea. Land and ocean are forever locked in conflict. Marine scientist Jens Sorensen defines a coastal area as "that part of the land affected by its proximity to the sea and that part of the ocean affected by its proximity to the land ... an area in which processes depending on the interaction between land and sea are most intense" (Clark 1996).

Coastal zones can be wafer-thin strips of coastline not more than a few Coastal Zone - Ocean World ters wide, extending from the low-tide mark inland; or they can extend in far as to include entire watersheds and may run seaward to the continent encompassing the full extent of a country's 200-nautical-mile Exclusive Ec Zone (EEZ) (OECD 1993).

Coastal zone Definition from Business & Finance Dictionaries & Glossaries

BTS Transportation Expressions

All United States waters subject to the tide, waters of the Great Lakes and Lake Champlain, specified ports and harbors on inland rivers, waters of the contiguous zone, other waters of the high seas subject to the National Contingency Plan, and the land surface or land substrate, ground waters, and ambient air proximal to those waters. The term "coastal zone" delineates an area of federal responsibility for response action. Precise boundaries are determined by agreements between the Environmental Protection Agency (EPA) and the U.S. Coast Guard (USCG), and are identified in Federal Regional Contingency Plans and Area Contingency Plans. (49CFR194)

By the Bureau of Transportation Statistics.

Merriam Webster (Online)

Coast: The land along or near a sea or ocean

Physical

The zone includes the beach, estuaries, the adjacent land draining directly into the coastal waters, and the offshore waters, usually out to the edge of the continental shelf. The physical characteristics are described in Types of Coasts.

Political

Trade & Transportation Dictionaries

- 1. Many people live in the coastal zone. Overall 38% of the world's population lives within 100 km of the coast or estuaries, and 44% live within 150 km of the coast...
- 2. The number of people living within 100 km of the coast increased from roughly 2 billion in 1990 to 2.2 billion in 1995 -39 percent of the world's population. From World Resource Institute, Earthtrends.
 - Thus, each year roughly 50 million more people move into the coastal zone worldwide.
- 3. The coastal zone is important because it is a source of fish and minerals.
- 4. The coastal zone is an important political entity.



Coastal Areas Defined

By their very nature, coastal zones are mercurial places, formed and reformed constantly by the irresistible forces of the sea. Land and ocean are forever locked in conflict. Marine scientist Jens Sorensen defines a coastal area as "that part of the land affected by its proximity to the sea and that part of the ocean affected by its proximity to the land . . . an area in which processes depending on the interaction between land and sea are most intense" (Clark 1996).

Coastal zones can be wafer-thin strips of coastline not more than a few ters wide, extending from the low-tide mark inland; or they can extend it far as to include entire watersheds and may run seaward to the continent encompassing the full extent of a country's 200-nautical-mile Exclusive Ec Zone (EEZ) (OECD 1993).

Coastal zone Definition from Business & Finance Dictionaries & Glossaries

BTS Transportation Expressions

All United States waters subject to the tide, waters of the Great
Lakes and Lake Champlain, specified ports and harbors on inland rivers, waters of the contiguous
zone, other waters of the high seas subject to the National Contingency Plan, and the land surface or
land substrate, ground waters, and ambient air proximal to those waters. The term "coastal zone"
delineates an area of federal responsibility for response action. Precise boundaries are determined by
agreements between the Environmental Protection Agency (EPA) and the U.S. Coast Guard (USCG),
and are identified in Federal Regional Contingency Plans and Area Contingency Plans. (49CFR194)

By the Bureau of Transportation Statistics.

Merriam Webster (Online)

Coast: The land along or near a sea or ocean

Coastal Zone - Ocean World

Physical

The zone includes the beach, estuaries, the adjacent land draining directly into the coastal waters, and the offshore waters, usually out to the edge of the continental shelf. The physical characteristics are described in Types of Coasts.

Political

- Many people live in the coastal zone. Overall 38% of the world's population lives within 100 km of the coast or estuaries, and 44% live within 150 km of the coast..
- The number of people living within 100 km of the coast increased from roughly 2 billion in 1990 to 2.2 billion in 1995 —39 percent of the world's population. From World Resource Institute, Earthtrends.
 - Thus, each year roughly 50 million more people move into the coastal zone worldwide.
- The coastal zone is important because it is a source of fish and minerals.
- 4. The coastal zone is an important political entity.

Simply, Great Lakes Coastal Communities touch our "inland seas" – Great Lakes waters (maybe connecting rivers too)

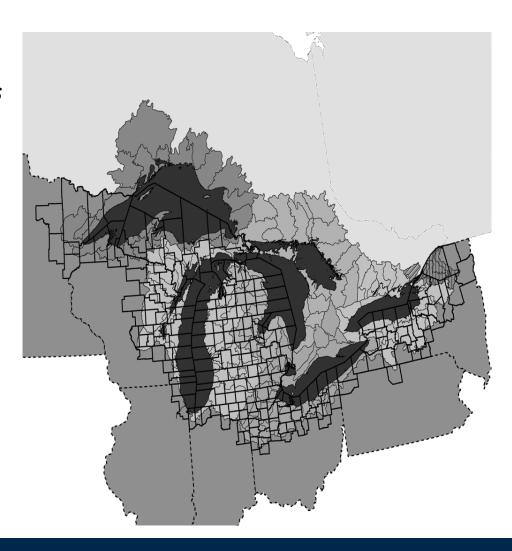
Trade & Transportation Dictionaries



There are a lot of them in Michigan!!

MI's Great Lakes Jurisdictions (Touching a Lake)

	<u>Total</u>	Great Lakes	Percent
Village	262	24	9%
City	273	43	16%
Twp	1,241	183	15%
County	83	41	49%
Total	1 050	201	160/
Total	1,859	291	16%





Planning for Great Lakes Coastal Community Resilience: Planning Issues

<u>Issues</u>

- Climate change
 - Increased droughts
 - Increased heat waves (tempered by lake effects)
 - Increase storminess (frequency, intensity)
 - Ecosystem / public health effects (disease vectors)
- Layered upon natural lake level fluctuations

Planning for Great Lakes Coastal Community Resilience: Planning Issues

Issues

- Climate change
 - Increased droughts
- Increased heat waves (tempered by lake effects)
- Increase storminess (frequency, intensity)
 - Ecosystem / public health effects (disease vectors)
- Layered upon natural lake level fluctuations

Coastal hazard threats (inundation, high-energy waves)

- Heat (social) vulnerability
- Economic sustainability (tourism, facilities, industry)
- Fairness (disaster mitigation, recovery, equity in opportunities / impacts)

Key Legal Doctrines

Police Power Prerogative





John McLean

Lemuel Shaw

To protect public health, safety, morals, and the general welfare (viewed expansively).











W. Blackstone O.W. Holmes, Jr.

Public Trust Doctrine








Justinian

H. de Bracton Matthew Hale

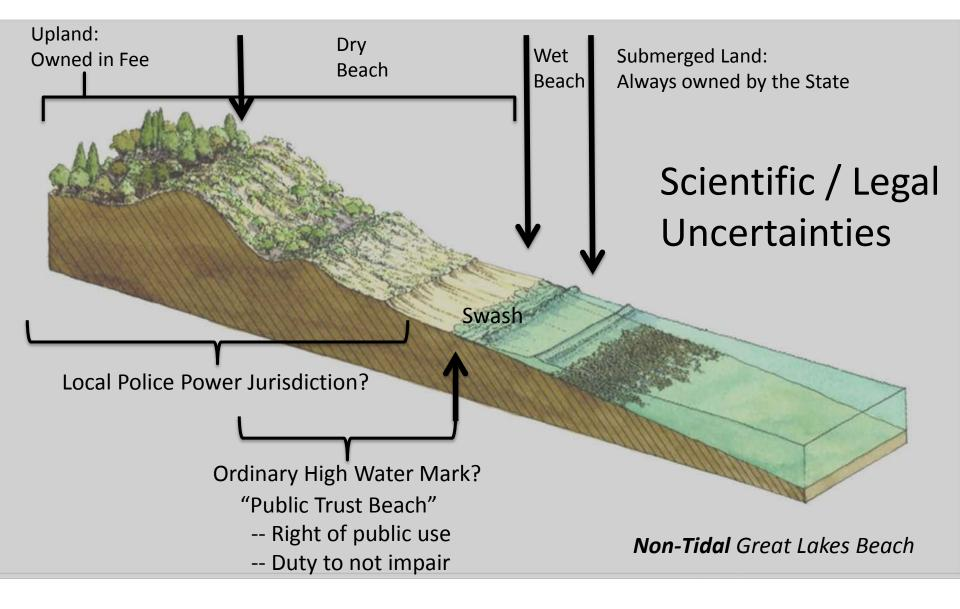




Jos. Angell

James Kent

Things common to all: the air, running water, the sea, and the shores of the sea.





Legal Uncertainties

*Two*Ordinary High Water Marks:

- "natural" (beach walking)
- "elevation" (regulatory)



Potential Consequences of No Local Control





Legal / Policy Analyses and Options

Figure 5. Updated extent of potential flooding and/or high-energy waves under "Lucky," "Expected," and "Perfect Storm" climate future conditions for the City of Grand Haven North Shore district.

Figure 9. Approximate Location of a 60-year Erosion Line in the North Shore District



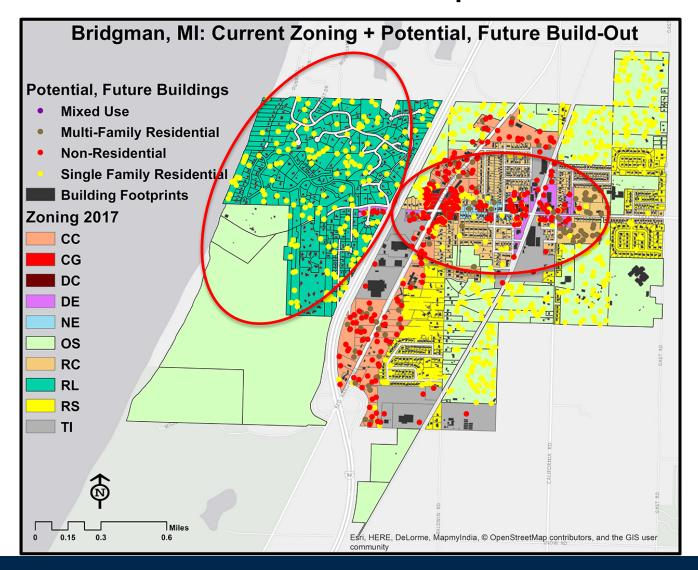
Looming Legal / Policy Problem:







Another: Coastal Dune Development



What Can Coastal Communities Do? Local Master Planning



Y BC

RDS DI

TMENTS FORMS & ORDINA

I WANT TO







PLANNING

The Planning Division provides long-range planning services and information regarding growth and development in the Township. Prior to submitting an application for a large scale development, time should be spent with staff to ensure the proposal aligns with the Master Land Use Plan and Zoning Ordinance. Furthermore, the Township Board is committed to ensuring developers pay the direct costs of any proposed projects, which include infrastructure extensions, consulting fees, and legal fees.

MASTER PLAN

A Master Plan creates a blueprint for the preservation of a community. It is the essential foundation upon which communities are built and guides not only the physical and economic development, but also accommodates social, environmental, and regional concerns. The planning process offers an opportunity to look broadly at local programs such as economic development, public infrastructure and services, environmental protection, and how they relate to one another by presenting a "big picture" look at the community today and articulating goals for the future. The land use plan resembles a series of goals and policies that are then used to guide future land use regulations and decisions, including zoning. A good plan clearly articulates the desires and aspirations of a community.

2016 RESILIENT GRAND HAVEN MASTER PLAN

- > Executive Summary
- > 2016 Master Plan
- > Coastal Report
- > Vulnerability Report

Planning – MPEA
Zoning – MZEA
General Police Power Ordinances
Infrastructure Policies / CIPs
Networked Plans / Management



Planning for Great Lakes Coastal Community Resilience: Data and Resources

- FEMA NFIP and related maps
- GIS data layers with multiple sources and features
- Historic aerial photos
- Coastal viewers (e.g., "Digital Coast")
- Multiple published/on-line handbooks and "tools"
- Community members' collective historic experiences and knowledge
- Innovative and energetic local leadership



Planning for Great Lakes Coastal Community Resilience: Approach

Addressing Uncertainty: Scenario-Based Planning

Climate Future	<i>"Lucky"</i>	<i>"Expected"</i>	"Perfect Storm" † Lake / † Stormy
Mgt Option	↓ Lake / ↓ Stormy	~ Lake / ~ Stormy	
Current Conditions	Lucky / Current	Expected / Current	Uh-Oh / Current
Future Buildout:	Lucky / Buildout	Expected /	Uh-Oh /
Current Zoning		Buildout	Buildout
Future Buildout: Adopt BMPs	Lucky / BMPs	Expected / BMPs	Uh-Oh / BMPs

For Each Scenario, Analyze Potential Impacts On:

- Land use (acreage, critical facilities, structures at risk)
- Fiscal (economic values of developed land at risk)
- Environmental / social wellbeing (wetlands, other natural features, cultural features)



Planning for Great Lakes Coastal Community Resilience: No-Regrets Policies

- Stormwater Management / Low Impact Development
- Preserve and Restore Wetlands / Natural Features
- Adopt setbacks / buffers from high-risk zones
- Promote clean energy
- Promote local, place-based, diverse economic development
- Promote equitable social and economic opportunities
- Engage the full community
- Do it all again (iterate and adapt)!!



